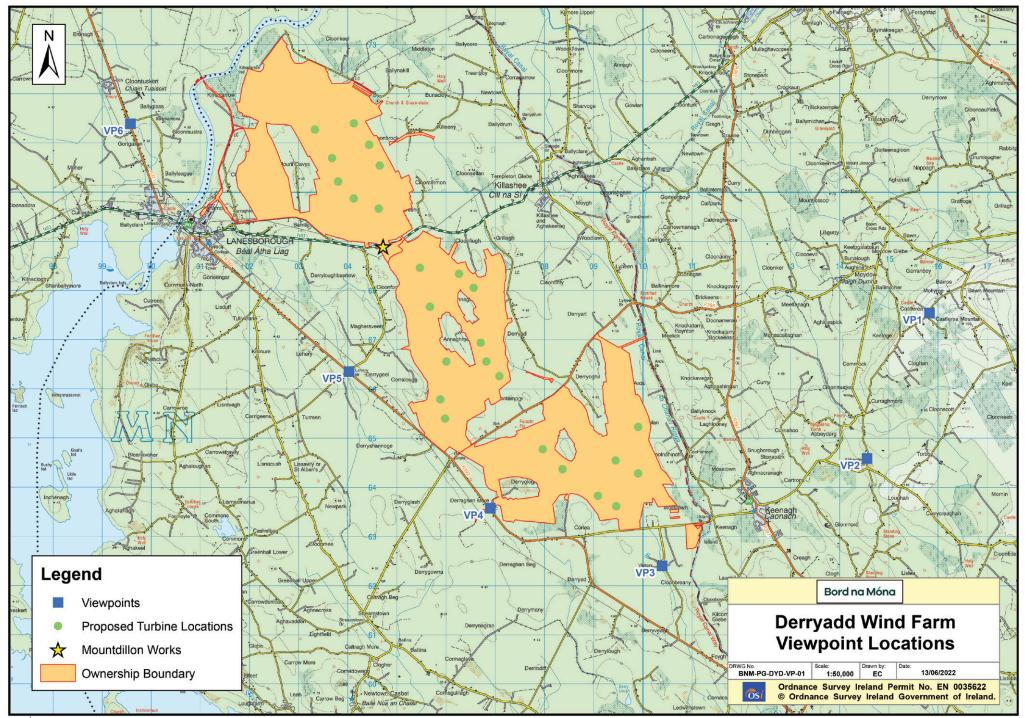
Photomontage Booklet for Proposed Derryadd Wind Farm

Summer 2022





2



Viewpoint 1: View adjacent to local road west of Ardagh near Castlerea approximately 6km East of the proposed development. VP1 on Viewpoint Locations map.

What is a photomontage?

A typical tool utilised in the assessment of the visual impact of a wind farm is a Photomontage. Photomontages are visualisations that superimpose an image of a proposed development upon a photograph or series of photographs and are used to illustrate the potential impact of a development on the existing landscape. A number of photomontages will accompany the planning application as part of the Landscape and Visual Impact Assessment (LVIA) for the proposed wind farm. Within this booklet you will find samples of the photomontages which will form part of the LVIA for this proposed development. To view a larger copy of the viewpoint map shown here please refer to the A2 double sided map.

Legend Derryadd WF Turbines






Viewpoint 2: View from road east of Keenagh near Abbeyderg Crossroads - approximately 4km Southeast of the proposed development. VP2 on Viewpoint Locations map.

Legend	
Derryadd WF Turbines	





Viewpoint 3: View adjacent to Corlea Trackway Visitor Centre - approximately 1km South of the proposed development. VP3 on Viewpoint Locations map.

	Legend	
De	erryadd WF Turbines	




Viewpoint 4: View adjacent to Derraghan More near Bord na Móna level crossing approximately 0.25km Southwest of the proposed development. VP4 on Viewpoint Locations map.




Viewpoint 5: View adjacent to Lehery Bridge - approximately 1.5km West of the proposed development. VP5 on Viewpoint Locations map.
















Viewpoint 6: View adjacent to Gortgallan - approximately 2.5km Northwest of the proposed development. VP6 on Viewpoint Locations map.

Legend	
Derryadd WF Turbines	